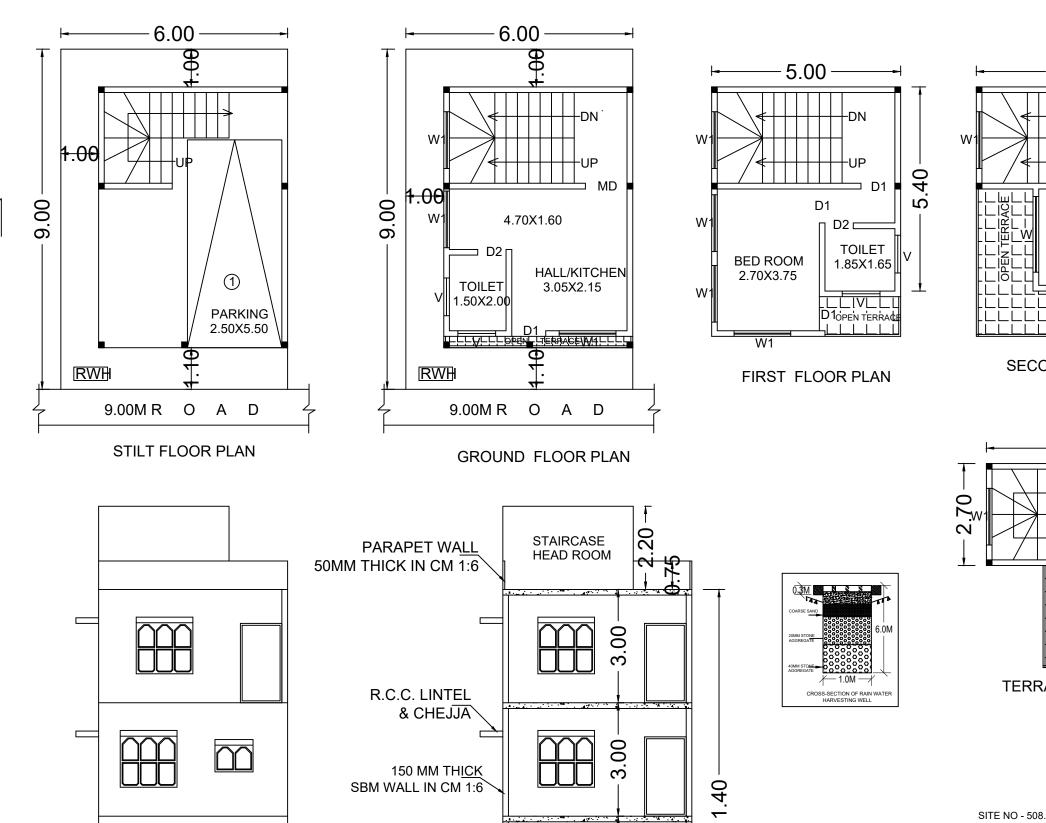
1.53

133.17

133.17

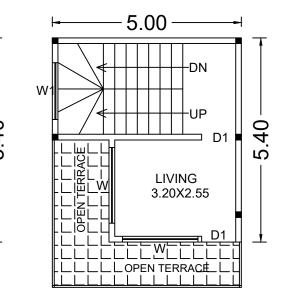


R.C.C. SLAB 150MM

THICK OF 1:2:4

FOUNDATION TO

STRUCTURAL DETAIL



SECOND FLOOR PLAN

- 5.00 -______ OPEN TERRACE OHT _LLLL<u>\\$QLA</u>F TERRACE FLOOR PLAN

-6.00 ;---

/ SITE NO - 497

9.00MR OTA D

SITE PLAN

is repeated for the third time. 19. The Builder / Contractor / Professional responsible for supervision of work shall not shall not

materially and structurally deviate the construction from the sanctioned plan, without previous approval of the authority. They shall explain to the owner s about the risk involved in contravention of the provisions of the Act, Rules, Bye-laws, Zoning Regulations, Standing Orders and Policy Orders of

sanction is deemed cancelled.

Special Condition as per Labour Department of Government of Karnataka vide ADDENDUM

Applicant / Builder / Owner / Contractor and the construction workers working in the construction site with the "Karnataka Building and Other Construction workers Welfare Board"should be strictly adhered to

2.The Applicant / Builder / Owner / Contractor should submit the Registration of establishment and list of construction workers engaged at the time of issue of Commencement Certificate. A copy of the same shall also be submitted to the concerned local Engineer in order to inspect the establishment and ensure the registration of establishment and workers working at construction site or work place. 3. The Applicant / Builder / Owner / Contractor shall also inform the changes if any of the list of

4.At any point of time No Applicant / Builder / Owner / Contractor shall engage a construction worker in his site or work place who is not registered with the "Karnataka Building and Other Construction

1.Accommodation shall be provided for setting up of schools for imparting education to the children o f construction workers in the labour camps / construction sites.

5.BBMP will not be responsible for any dispute that may arise in respect of property in question.

The plans are approved in accordance with the acceptance for approval by

to terms and conditions laid down along with this building plan approval.

Block USE/SUBUSE Details

				Block Land Use
Block Name	Block Use	Block SubUse	Block Structure	Category
A (1)	Residential	Plotted Resi development	Bldg upto 11.5 mt. Ht.	R

FRONT ELEVATION

Required Parking(Table 7a)

Bloc	Block Type	SubUse	Area	Units		Car		
Nam	e Type	Subose	(Sq.mt.)	Reqd.	Prop.	Reqd./Unit	Reqd.	Prop.
A (1) Residential	Plotted Resi development	50 - 225	1	-	1	1	-
	Total :		-	-	-	-	1	1

Parking Check (Table 7b)

Vehicle Type	R	eqd.	Achieved		
verlicie i ype	No.	Area (Sq.mt.)	No.	Area (Sq.mt.)	
Car	1	13.75	1	13.75	
Total Car	1	13.75	1	13.75	
TwoWheeler	-	13.75	0	0.00	
Other Parking	-	-	-	14.63	
Total		27.50		28.38	

FAR &Tenement Details

Block	No. of Same Bldg	Total Built Up Area (Sq.mt.)	Deductions (Area in Sq.mt.)		Deductions (Area in Sq.mt.)		Proposed FAR Area (Sq.mt.)	Total FAR Area (Sq.mt.)	Tnmt (No.)
			StairCase	Parking	Resi.				
A (1)	1	133.17	11.82	28.38	86.85	92.97	01		
Grand Total:	1	133.17	11.82	28.38	86.85	92.97	1.00		

Block :A (1)

00

SECTION AT X-X

Floor Name	Total Built Up	Deductions (Area in Sq.mt.)		Proposed FAR Area (Sq.mt.)	Total FAR Area	Tnmt (No.)	
	Area (Solmt.)		StairCase Parking Resi.		(Sq.mt.)	, ,	
Terrace Floor	11.82	11.82	0.00	0.00	0.00	00	
Second Floor	22.95	0.00	0.00	22.95	22.95	00	
First Floor	30.90	0.00	0.00	30.90	30.90	00	
Ground Floor	33.00	0.00	0.00	33.00	33.00	01	
Stilt Floor	34.50	0.00	28.38	0.00	6.12	00	
Total:	133.17	11.82	28.38	86.85	92.97	01	
Total Number of Same Blocks	1						
Total:	133.17	11.82	28.38	86.85	92.97	01	

SCHEDULE OF JOINERY:

BLOCK NAME	NAME	LENGTH	HEIGHT	NOS
A (1)	D2	0.75	2.10	02
A (1)	D1	0.90	2.10	05
A (1)	MD	1.10	2.10	01
A (1)	W1	1.50	2.10	01

SCHEDULE OF JOINERY:

BLOCK NAME	NAME	LENGTH	HEIGHT	NOS
A (1)	V	1.00	1.20	04
A (1)	W1	1.50	1.20	08
A (1)	W	2.00	1.20	02

UnitBUA Table for Block :A (1)

FLOOR	Name	UnitBUA Type	UnitBUA Area	Carpet Area	No. of Rooms	No. of Tenement
GROUND FLOOR PLAN	SPLIT GF	FLAT	86.85	40.44	2	1
FIRST FLOOR PLAN	SPLIT GF	FLAT	0.00	0.00	2	0
SECOND FLOOR PLAN	SPLIT GF	FLAT	0.00	0.00	1	0
Total:	-	-	86.85	40.44	5	1

Approval Condition

This Plan Sanction is issued subject to the following conditions

1. Sanction is accorded for the Residential Building at 497, 9TH BLOCK, SIR.M.V.LAYOUT, BANGALORE, Bangalore. a). Consist of 1Stilt + 1Ground + 2 only.

2.Sanction is accorded for Residential use only. The use of the building shall not be deviated to any

3.28.38 area reserved for car parking shall not be converted for any other purpose. 4. Development charges towards increasing the capacity of water supply, sanitary and power main has to be paid to BWSSB and BESCOM if any.

5. Necessary ducts for running telephone cables, cubicles at ground level for postal services & space for dumping garbage within the premises shall be provided.

6. The applicant shall INSURE all workmen involved in the construction work against any accident / untoward incidents arising during the time of construction. 7. The applicant shall not stock any building materials / debris on footpath or on roads or on drains.

The debris shall be removed and transported to near by dumping yard. 8. The applicant shall maintain during construction such barricading as considered necessary to prevent dust, debris & other materials endangering the safety of people / structures etc. in

9. The applicant shall plant at least two trees in the premises.

10.Permission shall be obtained from forest department for cutting trees before the commencement of the work.

11.License and approved plans shall be posted in a conspicuous place of the licensed premises. The building license and the copies of sanctioned plans with specifications shall be mounted on a frame and displayed and they shall be made available during inspections. 12.If any owner / builder contravenes the provisions of Building Bye-laws and rules in force, the

Architect / Engineer / Supervisor will be informed by the Authority in the first instance, warned in the second instance and cancel the registration if the same is repeated for the third time. 13.Technical personnel, applicant or owner as the case may be shall strictly adhere to the duties and responsibilities specified in Schedule - IV (Bye-law No. 3.6) under sub section IV-8 (e) to (k). 14. The building shall be constructed under the supervision of a registered structural engineer. 15.On completion of foundation or footings before erection of walls on the foundation and in the case of columnar structure before erecting the columns "COMMENCEMENT CERTIFICATE" shall be obtained. 16. Drinking water supplied by BWSSB should not be used for the construction activity of the building. 17. The applicant shall ensure that the Rain Water Harvesting Structures are provided & maintained in good repair for storage of water for non potable purposes or recharge of ground water at all times

having a minimum total capacity mentioned in the Bye-law 32(a). 18.If any owner / builder contravenes the provisions of Building Bye-laws and rules in force, the authority will inform the same to the concerned registered Architect / Engineers / Supervisor in the first instance, warn in the second instance and cancel the registration of the professional if the same

20.In case of any false information, misrepresentation of facts, or pending court cases, the plan

(HosadaagiHoodike) Letter No. LD/95/LET/2013, dated: 01-04-2013:

1.Registration of

workers engaged by him.

workers Welfare Board".

2.List of children of workers shall be furnished by the builder / contractor to the Labour Department which is mandatory. 3.Employment of child labour in the construction activities strictly prohibited. 4. Obtaining NOC from the Labour Department before commencing the construction work is a must.

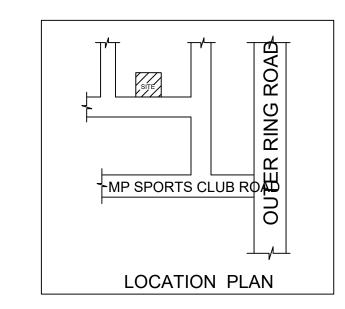
6.In case if the documents submitted in respect of property in question is found to be false or fabricated, the plan sanctioned stands cancelled automatically and legal action will be initiated.

the Assistant Director of town planning (RR NAGAR) on date:18/02/2020 vide lp number: BBMP/Ad.Com./RJH/2048/19-20

Validity of this approval is two years from the date of issue.

ASSISTANT DIRECTOR OF TOWN PLANNING (RR NAGAR)

BHRUHAT BENGALURU MAHANAGARA PALIKE



COLOR INDEX

PLOT BOUNDARY ABUTTING ROAD

PROPOSED WORK (COVERAGE AREA) EXISTING (To be retained)

EXISTING (To be demolished)

VERSION NO.: 1.0.11 AREA STATEMENT (BBMP) VERSION DATE: 01/11/2018 PROJECT DETAIL: Authority: BBMP Plot Use: Residential Inward No: Plot SubUse: Plotted Resi development BBMP/Ad.Com./RJH/2048/19-20 Application Type: Suvarna Parvangi Land Use Zone: Residential (Main) Proposal Type: Building Permission Plot/Sub Plot No.: 497 Khata No. (As per Khata Extract): BDA/RO/W/V/497/12-13 Nature of Sanction: New Locality / Street of the property: 9TH Location: Ring-III BLOCK, SIR.M.V.LAYOUT, BANGALORE Building Line Specified as per Z.R: NA Zone: Rajarajeshwarinagar Ward: Ward-129 Planning District: 301-Kengeri SQ.MT. AREA DETAILS: AREA OF PLOT (Minimum) 54.00 NET AREA OF PLOT (A-Deductions) 54.00 COVERAGE CHECK Permissible Coverage area (75.00 %) 40.50 Proposed Coverage Area (63.89 %) 34.50 Achieved Net coverage area (63.89 %) 34.50 Balance coverage area left (11.11 %) 6.00 FAR CHECK Permissible F.A.R. as per zoning regulation 2015 (1.75) 94.50 Additional F.A.R within Ring I and II (for amalgamated plot -) 0.00 Allowable TDR Area (60% of Perm.FAR) 0.00 Premium FAR for Plot within Impact Zone (-) 0.00 Total Perm. FAR area (1.75) 94.50 Residential FAR (93.42%) 86.85 Proposed FAR Area 92.97 Achieved Net FAR Area (1.72) 92.97

Approval Date: 02/18/2020 2:34:06 PM

Proposed BuiltUp Area

Achieved BuiltUp Area

Balance FAR Area (0.03)

Payment Details

BUILT UP AREA CHECK

Sr No.	Challan Number	Receipt Number	Amount (INR)	Payment Mode	Transaction Number	Payment Date	Remark
1	BBMP/35007/CH/19-20	BBMP/35007/CH/19-20	619	Online	9627302033	01/06/2020 5:59:21 PM	-
	No.		Head			Remark	
	1	Scrutiny Fee			619	-	

OWNER / GPA HOLDER'S SIGNATURE

OWNER'S ADDRESS WITH ID NUMBER & CONTACT NUMBER:

DHANALAKSHMI.K.R 505,18TH BLOCK,10TH MAIN ROAD, NEAR VIJAYNAGAR POSTOFFICE, MC LAYOUT, BANGALORE-40

ax o dickis

ARCHITECT/ENGINEER /SUPERVISOR 'S SIGNATURE

H. Narayana #10, Vinayaka Layout, 3rd Stage Vijayanagar./n#10, Vinayaka

3rd Stage Vijayanagar. BCC/BL-3.6/E-2850/2006-07

PROJECT TITLE:

PLAN SHOWING THE PROPOSED RESIDENTIAL BUILDING AT SITE NO - 497, 9TH BLOCK, SRI.M.VISVESHWARAIAH LAYOUT,BANGALORE. WARD NO - 129.

DRAWING TITLE:

1726811703-06-01-2020 05-11-38\$_\$DHANALAKSHMI

SHEET NO: 1